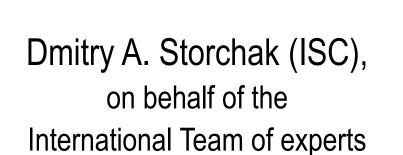
Global Instrumental Earthquake Catalogue (1900-2009)





risk e noun 1 a situation invo danger. 2 the possibility the pleasant will happen. 3 a per ing a risk or regarded in rela *risk.* • verb 1 expose to danger or 1

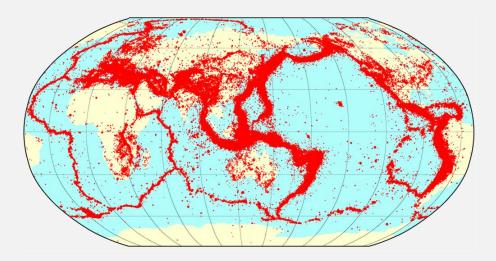
• very f expose to danger or a way as to incur the risk o engaging in (an action). PHRASES **at one's (own) risk** bility for one's own safety or (or **take**) **a risk (or risks**) act to expose onceal to danger







Purpose of the project



To compile the Reference Global Instrumental Earthquake Catalogue (1900-2009) to be used by GEM for characterization of the spatial distribution of seismicity, the magnitude

frequency relation and the maximum magnitude.

Overall Project Deliverables (May 2012):

- 110 years of relocated earthquake hypocenters;
- recomputed M_S (or other) magnitude values for relocated events;
- *M_W* values (with uncertainty) based on seismic moment where possible (mainly 1976-2009) and proxy values in other cases using appropriate empirical relationships;
- Database of above information with references to original sources, including scanned historical bulletin pages.

International Team of experts

To work on the project the ISC put together the Team of International experts in the field:

- ✓ Bob Engdahl (Colorado Uni, US)
- ✓ Dmitry Storchak (ISC, UK)
- ✓ Domenico Di Giacomo (ISC, *UK*)
- ✓ Antonio Villaseñor (IES Jaume Almera, Spain)
- ✓ István Bondár (ISC, UK)
- ✓ Peter Bormann (GFZ, emeritus, *Germany*)
- ✓ Willie Lee (USGS, emeritus, US)
- ✓ Graziano Ferrari (INGV/SISMOS, *Italy*)
- Peter Suhadolc and observers on behalf of the IASPEI: Roger Musson (BGS, UK), Johannes Schweitzer (NORSAR, Norway), Goran Ekstrom (Columbia Uni, US), Nobuo Hamada (JMA, Japan)

The team is assisted by further **eight** IT, Data Entry and Admin staff at the ISC.

The Project is managed by **Dmitry Storchak** with scientific input from **Willie Lee**.

Task 1: Earthquake Relocation

Approach:

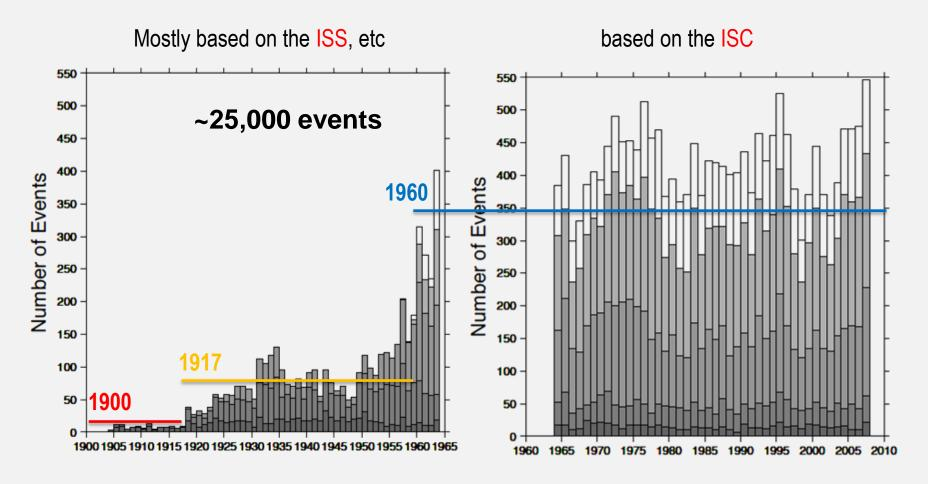
- 1. Earthquake depth to be determined as in the **Centennial Catalogue** (*Engdahl, van der Hilst and Buland, 1998*),
- followed by epicentre relocation done at the ISC using the new ISC Earthquake Locator (Bondár, Storchak, 2011)

Bulletin Data Sources:

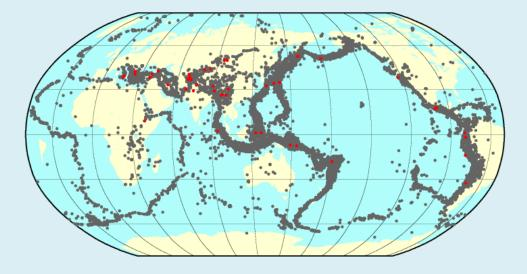
- 1. Abe and Noguchi (1900-1903)
- 2. Gutenberg Notepads (1904-1917)
- 3. BAAS (1913-1917)
- 4. ISS Bulletins (1918-1963)
- 5. ISC Bulletins (1964-2009)
- 6. a number of quality station (e.g. Uppsala) and network (e.g. JMA) bulletins as part of Task 3.
- ✓ 1900-1917: M_s≥7.5 worldwide + smaller shallow events in stable continental areas
- ✓ 1918-1959: M_s≥6.25
- ✓ 1960-2009: M_s≥5.5

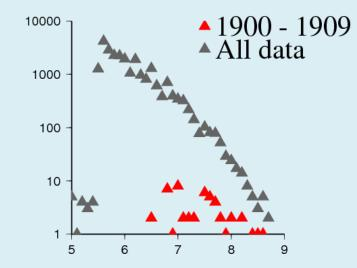


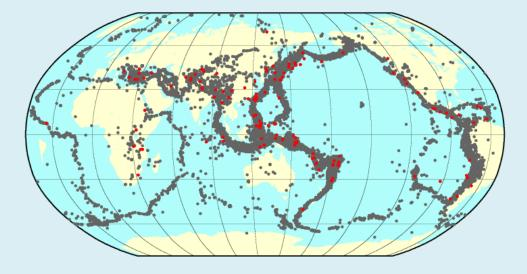
T1: Selected earthquakes (1st iteration)

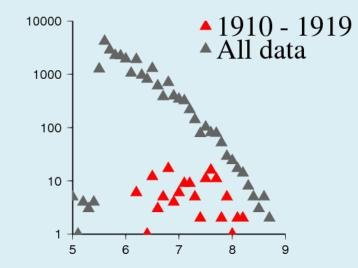


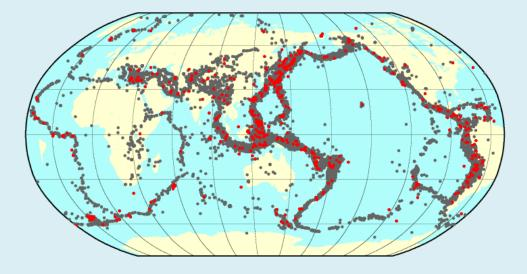
Bars (lightest to darkest) indicate the number of events with $Mw \ge 5.5$, 5.7, 6.0, 6.5, 7.0

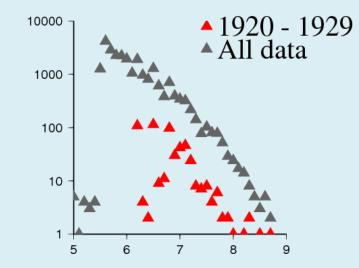


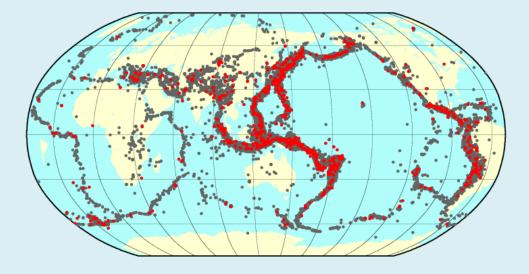


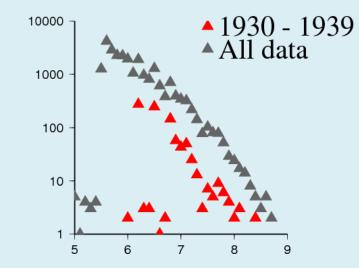


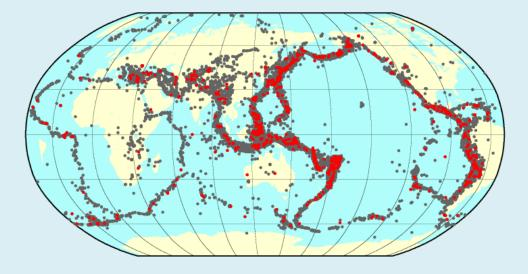


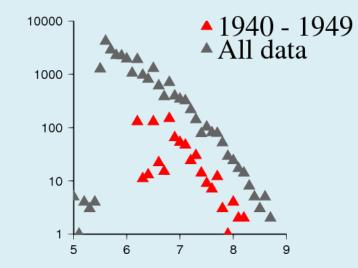


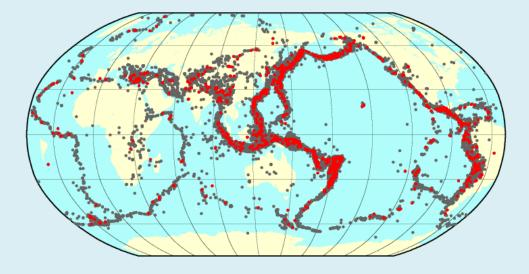


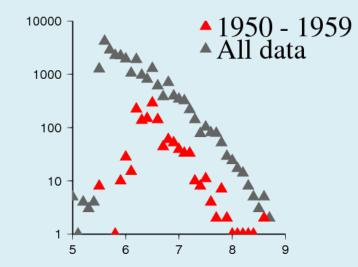


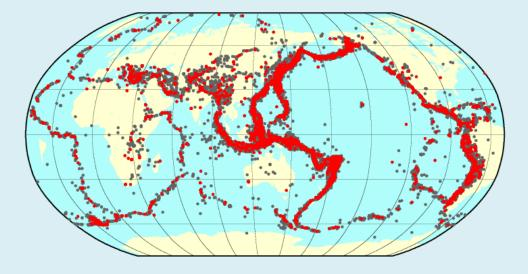


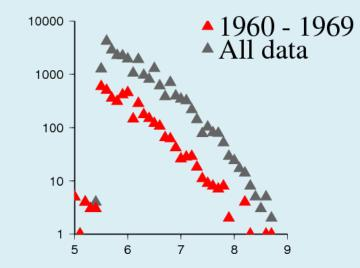


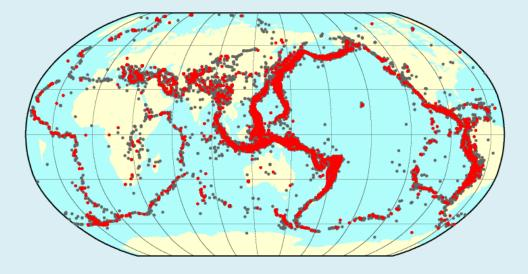


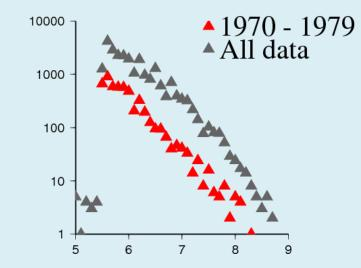


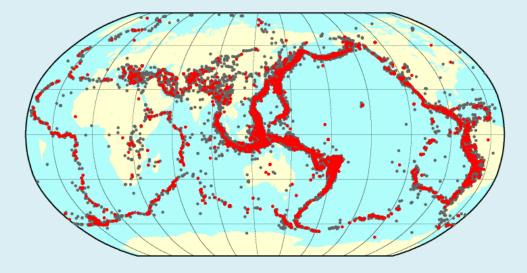


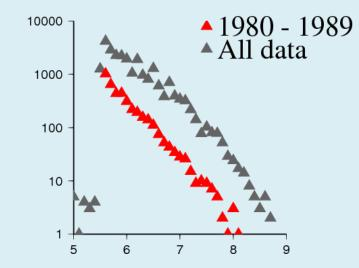


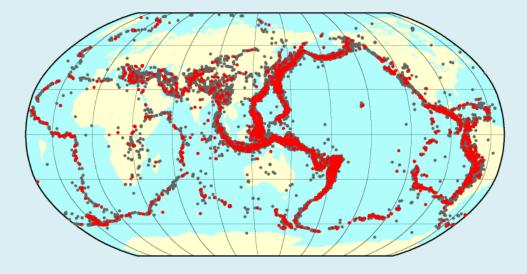


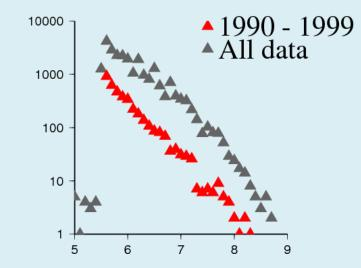


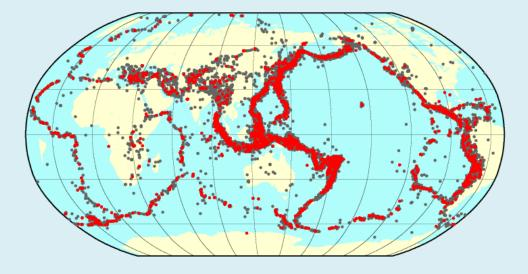


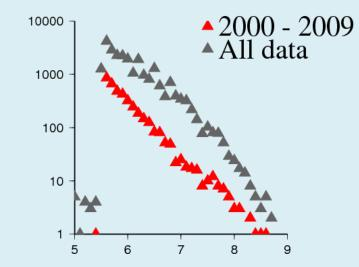












T1: Review of station positions

We conducted a rigorous review of position/elevation parameters of those seismic stations that reported to the ISS/ISC.

This review included station lists at the ISC, NEIC and LLNL.

Most inconsistencies have been resolved and new revised lists of station parameters and alternate station codes have been created.

A new feature of the station list is the addition of time periods over which the station parameters are valid.

Initial Test of the Location Procedure

In order to test our location procedures we started with one of the late instrumental periods of **1978-1999** because:

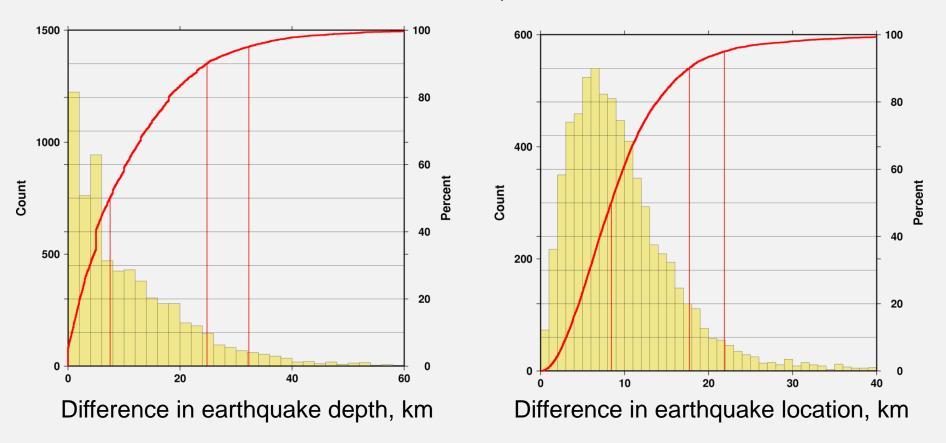
- 1. all bulletin data (arrival times, amplitudes, periods) are available as part of the ISC Bulletin
- 2. no additional data arrival time or amplitude data are expected to be gathered as part of Task 3

Location method:

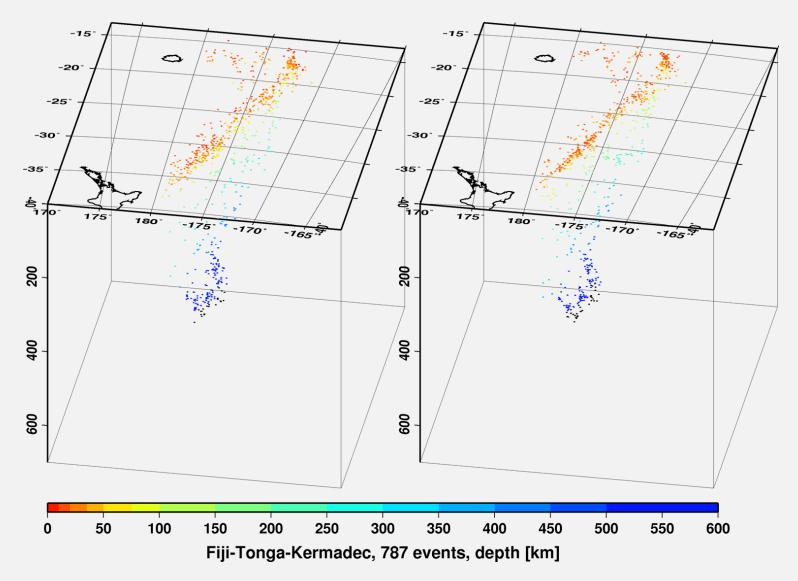
- 1. Determine event depth using the EHB style of processing (Engdahl, van der Hilst and Buland, 1998):
 - a) comprehensive analysis of near-event surface reflections off the daysurface inland and ocean bottom or water surface in the oceans;
 - b) Station patch corrections;
- 2. Use the **brand new ISC location** algorithm (Bondár and Storchak, 2011) with earthquake depths fixed to those from EHB analysis:
 - a) independent depth confirmation using depth phase stacking;
 - b) more accurate hypocentre locations due to correlated error structure taken into account (removes bias from uneven geometrical positioning of stations)

GEM (new ISC) versus original ISC locations

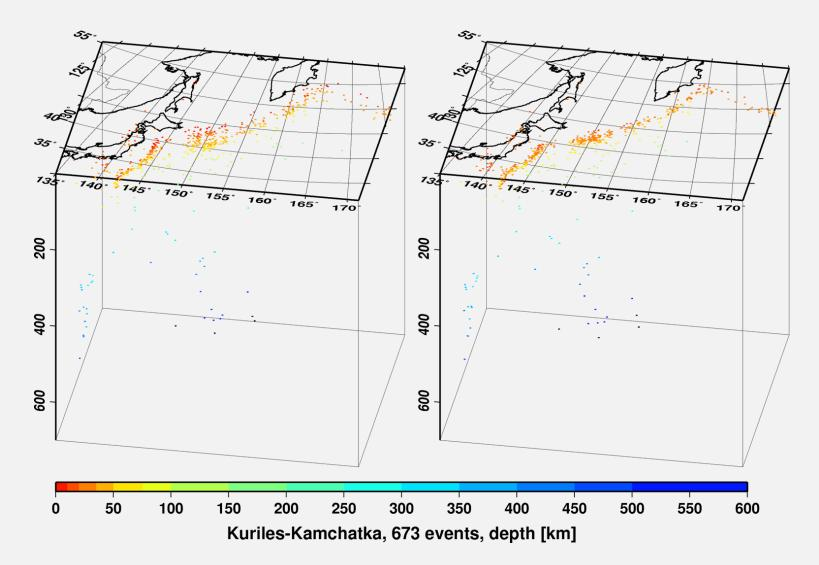
Test period:1978-1999, 6601 earthquakes



Fiji-Tonga-Kermadec



Kuril islands - Kamchatka



Task 2: M_S Computation

M_s is to be computed based on amplitude & period measurements of surface waves recorded at seismic observatories around the world:

□Already in the ISC database (1971-2009) and those □Collected from historical station bulletins as part of Task 3.

We shall provide:

- ✓ magnitude uncertainties,
- ✓ credible magnitudes based on several station measurements,
- ✓ using Alfa-trimmed mean in averaging process,
- ✓ recovering digitally available data that weren't used before,
- ✓ magnitudes consistent with hypocentre solutions from Task 1.



Task 3: Processing of Historical Seismic Station Bulletins

Huge undertaking, mostly manual work, essential to all Tasks of the Project;

We concentrate on quality sources first and expand as the deadlines permit;

We shall preserve link between the data in the database and the scanned pages of historical bulletins.

Identified & digitised for 1900-1970:

✓ Surface and body wave amplitudes
✓ Seismic wave arrival times

<u>Sources</u>:

- ✓ ISC warehouse
- ✓ Gutenberg Notepads, provided by Prof. Abe
- Berkley & USGS collection [formerly known as "Willie's garage"]
- JMA collection, provided by Dr Hamada
- ✓ BGS collection
- ✓ SISMOS/INGV scanned collection
- ✓ Hamburg University collection

ISC, Villaseñor, Bormann & Lee

24



Over many tens of years printed materials were received, processed and put away to storage in boxes in **chronological order**

To decide what observatory bulletins are most useful for GEM purposes we unpacked and sorted bulletins **per observatory**



internation	al Seismologic ×	a filment	a da a T		Phase in the	Color									Search with	Canada	_	1
International Seismological Centre	Internati									•			•		Search with	Google		
mission Forms	Reference Manag	ement P	age															
erences litudes	Riverview Colle	ge Ob	serva	tory														
mic Stations	Publication	Seismo	logical	Bulletir	ı													
	Address																	
agement	Town	Sydney																
rences	Region																	
mic Stations	Country	Australi																
	Other	+12/19	61															
er Websites	Туре	paper																
	GMT offset																	
	Amplitude Type																	
	Amplitude Units					1												
r and Host		Year	Jan	Feb	Mar	Apr	Мау	Jun	Jul	Aug	Sep	Oct	Nov	Dec				
em_amp 92.168.37.63		1909	×	×	9133	9134	9135	9136	9137	9139	9140	9141	9142	9143				
		1910	V 9119	√ 9120	√ 9121	√ 9122	√ 9124	√ 9125	√ 9427	√ 9428	√ 9429	√ 9430	√ 9432	9433				
		1911	9784	9785	9786	9787	9788	9789	9790	9791	9792	9793	9795	9794				
		1912	9114	9115	9116	9117	9447	9449	9796	9797	9798	¥ 9800	9801	9802				
		1913	9098	\checkmark	\checkmark	\checkmark	9451	9103	9105	9106	9107	9108	9109	9 110				
		1914	9083	9084	9085	9087	9088	9089	9090	9091	V 9092	9094	9095	9096				
		1915	9066	9067	9068	\checkmark	9071	9453	9454	9072	9073	9074	9075	9076				
		1916	9059	9060	9061	9062	9063	9064	9804	\checkmark	9806	×	×	×				
		1917	9035	9807	9808	9809	9 037	V 9810	9039	9041	9043	9044	V 9050	9051				
	1				-	1	1		1	1			1					

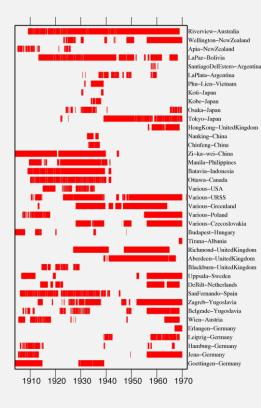
A browser-based software tool was designed, programmed and tested to assist the Data Entry staff in registering main parameters of each publication.



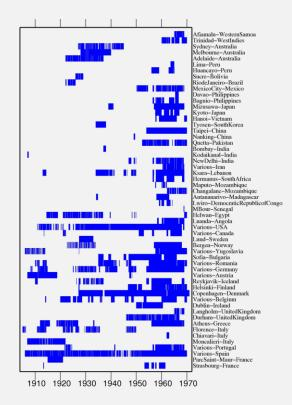
Availability, contents and quality of each publication over a long period of time were carefully reviewed by Seismologist

As a result of Seismologist's review, all publications were subdivided into three groups:

Most Useful – start entering




Useful, if funding permits



Not Useful - pack away



Control Control Control Control Acceleration for phases which are not associated to any hopponeter. Fest we need the reference to the surger of the information which shaded to any hopponeter. Fest we need the reference to the surger of the information which shaded to any hopponeter. Fest we need the reference to the surger of the information which shaded to any hopponeter. Fest we need the reference to the surger of the information which shaded to any hopponeter. Fest we need the reference to the surger of the information which shaded to any hopponeter. Fest we need the reference to the surger of the information which shaded to any hopponeter. Fest we need the reference to the surger of the information which shaded to any hopponeter. Fest we need the information which shaded to any hopponeter. Fest we need the information which shaded to any hopponeter. Fest we need the information which shaded to any hopponeter. Fest we need the information which shaded to any hopponeter. Fest we need the information which shaded to any hopponeter. Fest we need the information which shaded to any hopponeter. Fest we need the information which shaded to any hopponeter. Fest we need the information which shaded to any hopponeter. Fest we need to any hopponeter. Fest we neary hopponeter. Fest we neary hopponeter. Fest we near	
And And And And And And And And And And	
Arrow of the standard of	
Application Realing Consents Application • Application • Application • Application	
Application • additional BD 106 (12) · additional	
Instant • Status (set of the same status being set of the same status being to the s	
Build gaps Build gap	
Addition	
the same states link of same states where any states link of the same sta	
ad here: add here: ad	
Advance Adv	
22333733 ArgRoules are introduced by reading. Any phases initial to the same earthquake (i.e. sinitar datetime and distances) inported by the same station being to the same station. Date and Time Place information N	
The same reading. Date and time Place information Amplifulo information Date and time Place information N E Z	
Date and Time Phase information N E Z	
Year North Day Hour min sec Ipfm spfm onset Phase C1 C2 C3 Per Amp Per Amp Per .	1
	Amp Per Amp
Amplitude information	
Date and Time Phase information N E Z	7
Year Hennh Day Hour min sec lyfm syfm onset Phase C1 C2 C3 Per Amp Per Amp Per .	Amp Per Amp
Amplitude information	
Date and Time Phase information N E Z	7
Year Month Day Hour min sec Ipfm apfm onset Phase C1 C2 C3 Per Amp Per Amp Per .	Amp Per Amp
Amplitude information	
Date and Time Phase information	P P

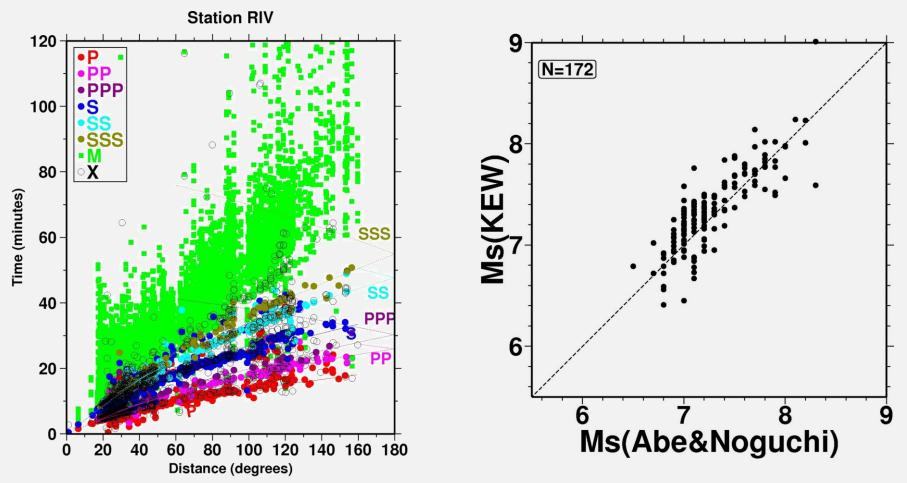


Software applications were developed to organise actual data entry into the database.



Data entry work started with two clerks working their way through selected publications under the guidance of seismologist. Three additional clerks were hired based on the first progress assessment.

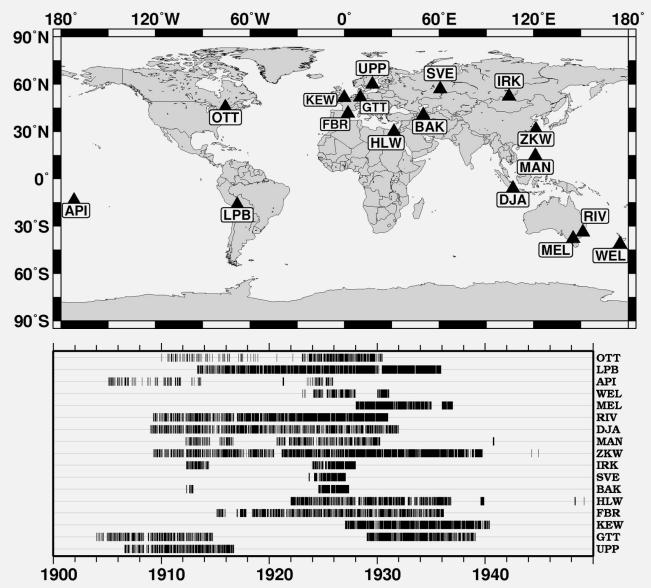
Data checks



As data are entered into the database, seismologists make routine checks of new data usability by reviewing standard data plots such as travel-time plot for various seismic phases (left) and single station magnitude comparisons with credible sources (right).

GEM Outreach, Beijing

Quality Station Bulletins for 1904-1940



In order to get started with the relocation and magnitude re-estimation effort sooner, we initially limited the bulletin data entry work to the period before 1940.

Once finished, the data entry staff will start entering data for the period 1941-1971.

This will allow all members of the Team to simultaneously work on the project in order to finish in line with the deadlines.

Task 4: M_w Computation and Scientific Evaluation

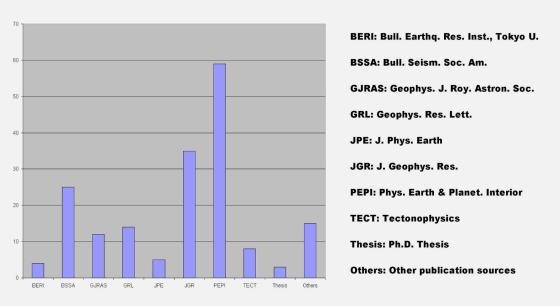
For each seismic event we shall provide M_w with uncertainty via M_o or via M_S or via other magnitude types using empirical relationships

We shall evaluate the catalogue's spatial and temporal completeness & thoroughly document all unavoidable temporal and spatial gaps



T4: *M_W* Compilation

Whilst awaiting for surface wave amplitude data being entered in Task 3, we started with compilation of Mo/Mw data published in scientific literature for the largest earthquakes occurred prior to 1976 (start of GCMT project). So far, 182 publications have been processed that cover approximately 400 largest seismic events worldwide.



We are working with at least one other GEM Global component, the Active Fault Project, aiming to use the fault rupture data for ~100 more earthquakes to calculate M_W .

With the help from Columbia University we are hoping to complement the existing collection of M_W from Global CMT project (1976 onwards) with estimates of M_W uncertainties.

Task 5: Data Integration, Management & Dissemination

The GEM Database is being put together based on the standard ISC schema; it will include:

- ✓ ISC Bulletin (1964-2009);
- ✓ ISS Bulletin (1918-1963);
- ✓ BAAS Bulletin (1913-1917);
- ✓ Gutenberg Notepads (Abe's adaptation) (1904-1917);
- ✓ Abe's catalogue (1900-1903);
- ✓ Arrival times, amplitudes and periods entered from the historical paper based bulletins of high quality stations from the ISC warehouse collection with gaps filled from collections at USGS/Berkeley (1900-1971);
- \checkmark JMA historical bulletin;
- \checkmark M_0 and M_W from scientific literature;
- \checkmark GCMT magnitude uncertainties (1976-2009);
- \checkmark Mw based on Active Fault Project's data.



Task 6: Overall Project Management


Start-up **funding** from GEM was received by the ISC at the very end of April 2010 and **distributed** between participants; equipment purchased; work started.



34

The **Kick-off meeting** of principle workers with the IASPEI observers on board was conducted on May 27-28, 2010 at the ISC with IASPEI observers present or following the meeting on-line.

GEM Outreach, Beijing

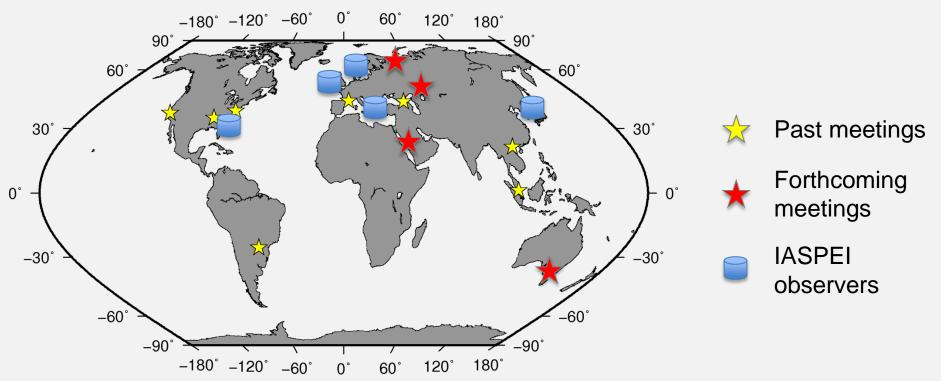


Two members of the team worked at the ISC for several weeks

- First Annual **Reports** from Task Leaders received.
- The **next coordination meeting** is planned during the IUGG in 4 weeks.



Project Outreach



- Establishing a wide recognition of the final GEM Global Reference Earthquake Catalogue among professionals in the field is one of the main goals of the project.
- ✓ We made a special effort (at no extra cost to the project) to popularise our work during a large number of international scientific gatherings around the world, sometimes in places that GEM hasn't reached yet.
- ✓ The Project developments are also monitored by the IASPEI observers.

Summary

- \checkmark The project has reached the mid-point;
- ✓ Good progress is achieved in all key Tasks;
- Healthy balance between the costs and value & quality of results is observed;
- Good communication within the International Team is maintained;
- Possibilities of collaboration with other GEM Global Hazard Components are explored;
- GEM Instrumental Catalogue development is widely popularised around the world;
- ✓ We are on track to finish on time and produce the Catalogue that GEM would be able to consider as one of its flagship products.

























